# Leading practices for assessing the integrity of confining strata: application to mining and coal-seam gas extraction

Wendy Timms<sup>1,3,4</sup>, Ian Acworth<sup>2,3</sup>, Adam Hartland<sup>2,3</sup>, David Laurence<sup>1,4</sup>

<sup>1</sup>School of Mining Engineering, University of New South Wales, Sydney, NSW 2052, Australia, w.timms@unsw.edu.au

<sup>2</sup>School of Civil and Environmental Engineering, University of New South Wales <sup>3</sup>National Centre for Groundwater Research and Training and UNSW Connected Waters Initiative

<sup>4</sup>Australian Centre for Sustainable Mining Practices, University of New South Wales

#### Abstract

Confining strata, or aquitards that act as low permeability seepage barriers, can limit potential impacts of depressurization or dewatering and migration of contaminants associated with mining and coal seam gas (CSG) development. Innovative geophysical and hydrochemical methods are recommended in a staged approach to best practice aquitard assessment including coupled numerical modelling. For example, tests of drill core in the new NCGRT geotechnical centrifuge have enabled relatively rapid measurement of permeability or vertical hydraulic conductivity (K<sub>v</sub>) of clayey sediments and shale (K<sub>v</sub> 10<sup>-9</sup> to <10<sup>-12</sup> m/s). Stratigraphic and structural data and 3D modelling are also required to assess lateral continuity, and the likelihood of preferential leakage paths.

Keywords: confining strata, aquitard, seepage barrier, permeability, integrity

#### Introduction

Naturally occuring seepage barriers can limit potential impacts of depressurization or dewatering and migration of contaminants. Such low permeability strata are known as confining strata or aquitards. An ideal aquitard is a deep or thick material of low permeability, that is laterally continuous and without preferential flow paths (e.g. fracture networks). Plastic clay rich material can form an effective aquitard provided that there is no loss of hydraulic integrity due to faults or geological structures, and where they are resistant to stress fractures from drilling or subsidence. Potential contaminants can be effectively contained by an aquitard where solute fluxes are controlled by chemical gradients (diffusive transport), and less controlled by flow (advective transport), and geochemical reactions act to degrade or isolate salts, trace metal or organic constituents.

The volume of groundwater flow to underground mine workings or during coal seam gas (CSG) production can have implications for safe and efficient extraction and for potential impacts on shallow aquifers, or nearby rivers, lakes and wetlands. For example, tunneling and coal mining beneath large water bodies with negligible inflows is practised where geological conditions are favourable. Extraction of water for coal seam gas (CSG) production is required to reduce the hydraulic head at the coal seam sufficiently to enable gas desorption. The feasible design of water extraction systems to achieve this low hydraulic head depends on many factors including the permeability of the coal seam, and the degree of

vertical disconnection or connectivity through the overburden. Proponents of mining or CSG developments in areas of perceived high risk of vertical connectivity will be subject to consent conditions that require a mining method to be demonstrated with no adverse environmental impact. Community scrutiny of these developments has reached such an intensity that the Federal Government has appointed an expert committee to ensure that both coal mining and coal seam gas proposals will have minimal impact on water resources (see http://www.environment.gov.au/epbc/about/coal-seam-interim-committee.html).

The objective of this paper is to discuss leading practice methods for assessing the hydraulic integrity of aquitards for underground mining and CSG operations. A staged approach is recommended for assessing aquitard integrity, depending on the degree of risk and the proximity of high value aquifers and surface waters. Examples of innovative methods are given, although detailed information on each method is beyond the scope of this overview paper.

## Methods

Table 1 outlines a proposed approach for leading practice assessment of the integrity of confining strata (aquitards) for underground mining and coal seam gas extraction. The appropriate level of practice for a given site (Level 1, 2 or 3) would depend on the risk of significant vertical leakage. If vertical leakage is significant, depressurization may not be effective, or environmental impacts could be detected and considered to be unacceptable.

## **Results and Discussion**

The concept of leading practice is simply the best possible way of conducting activities for a given area, such as the conceptual system in Figure 1. The key hydrogeological features of this coal bearing section are illustrated, including the role of confining strata, and possible seepage pathways.

As new challenges emerge and new solutions are developed, it is important that leading practice be flexible in developing solutions that match site-specific requirements (Laurence, 2011). Leading practice is therefore as much about possible approaches (Table 1) as it is about a fixed set of practices or a particular technology. For example, new technologies such as the centrifuge permeameter can provide data on matrix permeability and transport properties of confining strata, as one part of an overall assessment approach. Level 1 information and assessment approaches are typical of approaches with limited emphasis on confining strata, while Level 3 provides an indication of more robust and innovative approaches that could be deployed for a high risk site. The practices in Table 1 are not intended to be prescriptive or exclusive. A key point of these suggested leading practices is that multi-disciplinary approaches that combine a number of independent and complimentary assessments would increase the confidence in the findings.

Remote sensing and geophysical surveys are typically part of early geological assessments of potential coal mining and coal seam gas extraction. Table 1 suggests that Level 1 airborne and remote sensing could be enhanced at Level 2

| Information &<br>assessment               | Level 1  | Level 2   | Level 3   |  |
|---|--|---|---|--|
| Geophysical<br>surveys                    | Appropriate<br>airborne/remote<br>sensing methods  | L1 + appropriate<br>ground surveys eg.<br>Seismic reflection  | L2 + baseline<br>InSAR and geodetic<br>surveys,<br>microseismic<br>monitoring   |  |
| Drilling and strata sampling              | Grab samples from rotary mud drilling  | Minimally disturbed core  | L2 + preservation<br>of target core in<br>sealed plastic  |  |
| Geophysical<br>logging                    | Qualitative logs<br>(eg. Natural gamma)  | L1 + quantitative logs<br>to identify strata  | L2 + logs for<br>defining strata<br>properties and<br>defects   |  |
| Groundwater<br>pressure<br>Hydrochemistry | Aquifers only<br>Aquifers only, pH, EC,<br>temperature and<br>major ions   | L1 + data within<br>confining strata<br>L1 + stable isotope<br>tracers and aquitard<br>porewater chemistry<br>from core, multiple<br>sample sites/cores | L2 + continuous<br>logging<br>L2 + multiple<br>sampling events,<br>organic and<br>radioisotope<br>tracers, assess<br>potential leaching<br>of solid phases      |  |
| Permeability                              | Aquifers only<br>(AS 2368-1990)  | L1 + bore permeability<br>tests (packer, drill<br>stem tests etc.)  | L2 + core matrix<br>permeability<br>testing (ASTM<br>D6527 or ASTM<br>D7664)  |  |
| Geomechanical<br>integrity                | n/a<br>(requires cores)  | Index properties<br>(eg. plasticity), rock<br>quality designation   | L2 +<br>Extensometers,<br>rock mass strength<br>& tensile strength<br>of core   |  |
| Regional<br>structural<br>analysis        | Small scale geological<br>mapping  | Large scale geological<br>mapping & 3D<br>geological model  | L2 + groundwater<br>data in each key<br>structural area (eg.<br>either side of fault),<br>assess lateral<br>continuity &<br>subcropping                         |  |
| Depressurization<br>and/or<br>subsidence  | Estimated cone of<br>depression extent<br>over time, estimated<br>subsidence/upsidence<br>(valley bulge) as<br>appropriate | Modelled estimates of<br>depressurization or<br>subsidence/upsidence,<br>horizontal stress<br>conditions  | L2 + models for<br>variations over<br>time (eg. Pore<br>pressure recovery<br>rates, principal<br>stresses)<br>constrained by<br>direct data and<br>observations |  |

**Table 1** Leading practice for assessing the integrity of confining strata (aquitards) forunderground mining and coal seam gas extraction.

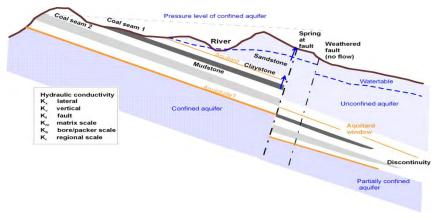
| Information &<br>assessment | Level 1              | Level 2                | Level 3            |  |
|-----------------------------|----------------------|------------------------|--------------------|--|
| Groundwater                 | Aquifer layers,      | Model multiple         | L2 + flow and      |  |
| modelling                   | 'conductance' factor | realisations of        | recharge           |  |
| approach                    | for vertical flow,   | heterogeneity and      | boundaries         |  |
|                             | steady state         | structures, hydraulic  | constrained by     |  |
|                             | calibration          | values constrained by  | direct data        |  |
|                             |                      | direct data, transient | L2 + coupled       |  |
|                             |                      | calibration and        | processes for      |  |
|                             |                      | verification etc.      | deformable,        |  |
|                             |                      |                        | fractured or       |  |
|                             |                      |                        | multiphase flow as |  |
|                             |                      |                        | appropriate        |  |
| Integrated                  | Groundwater focus    | Multi-disciplinary     | L2 + research and  |  |
| assessments                 |                      | approaches using       | development of     |  |
|                             |                      | established methods    | improved/more      |  |
|                             |                      |                        | efficient methods  |  |

with appropriate ground surveys, and at Level 3 with the addition of more advanced methods if there is a high risk of impacts due to ground disturbance. For example, radar interferometry is a well-known technique that can measure the ground movement of a wide-area, and which has been widely used for monitoring subsidence due to underground mining (Ng et al., 2010).

The differential interferometric SAR (DInSAR) technique has the potential to precisely observe the ground displacement with an accuracy down to a few millimetres. To detect ground motion, satellite images over time are compared, and verified with available geodetic ground surveys.

Many techniques for assessing confining strata were developed for glacial tills in North America, including for example, direct analysis of stable isotopes on core samples (Hendry and Wassenaar, 2010). Deuterium isotopes often have distinctive end-members (enriched or depleted) that provide unique tracers of mixing, and enable more detailed vertical profiles of porewater characteristics than is possible from a limited number of multi-level piezometers (Figure 2b). A Level 3 assessment with analysis of minimally disturbed core, could for example, identify strata that form the most effective hydraulic barrier. Without such detailed information, averaging of groundwater level data collected from aquifers above and below a confining strata could be misleading (Figure 2b). The utility of multiple organic tracers for assessing potential vertical connectivity is presented by Hartland et al. (2012). Dissolved organic matter (DOM) was characterised using liquid chromatography organic carbon detection (LC-OCD), fluorescence spectroscopy, and total organic carbon (TOC) concentration and stable carbon isotopes ( $\delta^{13}$ C), supplemented by liquid chromatography tandem mass spectrometry (LC-MS/MS) analysis of anthropogenic tracers such as atrazine and pharmaceuticals.

Methods are being developed by a UNSW team, as part of NCGRT research, to improve numerical models by assessing aquitard integrity at field sites, and with laboratory testing. Field site characterization has included geophysical techniques (gravity, resistivity, cross-hole seismic) to assess moisture and cracking status of shallow aquitards. Drilling projects to date have confirmed that coring, although more expensive and time consuming, produces far more accurate lithology logs than rotary mud methods and grab sampling that miss fine sediment, and permeable pathways that can occur within confining strata. For example, Timms and Hendry (2003) reported that the downwards migration of brine through a fractured till was very limited by a deeper unoxidized till with no visible fractures (Figure 2a). Geophysical logging, core porewater analysis and centrifuge permeameter testing were all part of the assessment of the integrity of the low permeability barrier at this potash mine site.



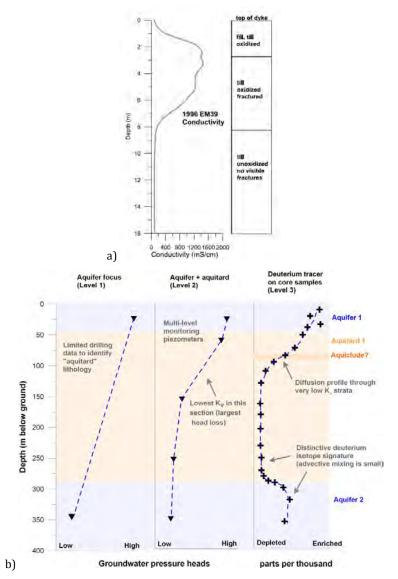
*Figure 1* Groundwater conditions in a coal bearing sequence (modified after Thomas 2002)

The hydraulic conductivity of aquifers and aquitards is important for assessing whether or not vertical connectivity could be significant. A conceptual cross-section indicates that seepage can occur laterally and vertically (Figure 1). Differences in hydraulic conductivity measured at matrix scale (core samples), during bore tests (eg. aquifer pump test, or drill stem tests) and for regional scale models may be attributed to preferential flow. Flow pathways could occur for instance, via conductivity faults, while other faults filled with weathered clay act as flow barriers that compartmentalise a groundwater system (Figure 1).

Tests of drill core in the new NCGRT geotechnical centrifuge using ASTM D7664-10 have enabled relatively rapid measurement of vertical hydraulic conductivity (Kv) of clayey sediments and shale compared with standard test methods (Table 2). The technical specifications of the Broadbent GT18 (875 RPM<sub>max</sub>, 2 m diam.) centrifuge, including the permeameter module (550 G<sub>max</sub> for 2 × 4.2 kg samples) has been established in a new facility at UNSW (Timms, 2012).

The centrifuge permeameter enables large permeability datasets to be obtained in reasonable time for confining strata. Recent K<sub>v</sub> data of semi-consolidated smectite varied from  $10^{-9}$  to  $10^{-10}$  m/s depending on stress state, at depths of up to 40 m in the Gunnedah coalfields area. By contrast, shale can be 100 to 1000 times less permeable with test values to date ranging from  $10^{-10}$  to  $<10^{-12}$  m/s (or <0.0000001 m/day). With future development of instrumentation in the NCGRT-

UNSW facility, even lower K values could be measured, along with the variation of K value with moisture or saturation.



**Figure 2** a) Geophysical logging to detect base of oxidized fractured zone in glacial till at a potash mine (Timms and Hendry, 2003) b) Conceptual schematic of information provided by Level 1-3 aquitard assessment

Findings so far have highlighted the sensitivity of K to moisture content and small fractures. Minimally disturbed core samples from depths greater than 100 m have been tested, although load restrictions in this centrifuge cannot match in situ lithostatic stresses at such depths. Nevertheless, the permeability values are consistent with larger permeability datasets for shales (Neuzil, 1994). In contrast to aquicludes (zero flow), the flow of groundwater through aquitards is typically very slow, but could be significant for large areas over long time periods if underlying aquifers remain depressurized (Timms, 2012). Effective zero flow conditions are possible when K and hydraulic gradient reduce linear flow velocity to a point where solute transport is dominated by diffusion (associated with a solute concentration gradient).

**Table 2** Standard test methods for measurement of hydraulic conductivity - fine grainedsoils during lowering of groundwater level and wetting and drying (ASTM 2010, D 7664-10).

| Test Method                               | Equipment   | Advantages   | Disadvantages             | Testing<br>time<br>for silty<br>clays |
|---|---|--|---------------------------|---------------------------------------|
| Rigid wall<br>permeameter <sup>1</sup>    | Oedometer with<br>outflow<br>measurement <sup>2</sup> | Stress control,<br>volume change<br>measurements                   | Impedance of              | 1-2 weeks                             |
| Flexible wall<br>permeameter <sup>1</sup> | Permeameter with outflow control <sup>2</sup>         |  | porous stone              | 1-2 WCCK5                             |
| Centrifuge<br>permeameter                 | Centrifuge<br>permeameter,<br>instrumentation         | Fast testing time,<br>best for wetting<br>and drying<br>hysteresis | Equipment<br>requirements | <1 week                               |

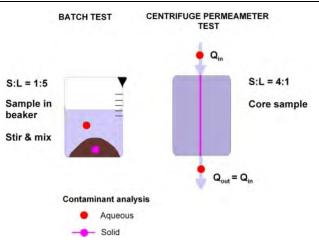
<sup>1</sup>Axis translation method, <sup>2</sup>with high entry porous disc

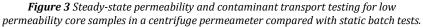
Steady state flow conditions in the centrifuge also enable reactive transport experiments to quantify the degree of contaminant retardation under in situ conditions (Figure 3). A range of other tests are also possible for no flow and transient flow conditions in the centrifuge permeameter module (Table 3). For example, retardation of trace metals and analogues of radio-nuclides were defined

Table 3 Centrifuge permeameter test setups

| Test Setup     | Centrifuge permeameter measurements                        |  |
|----------------|--|--|
| No flow        | Compressibility, specific storage, pore water extraction   |  |
| Steady flow    | Permeability, reactive transport, effective porosity       |  |
| Transient flow | Permeability with variable moisture, water retention curve |  |

for a natural glacial till seepage barrier over thousands of years during 3 months of centrifuge modelling (Timms et al. 2009). Analysis of both aqueous phase (core effluent) and solid phase (core dissection after testing) enable a very large range of retardation values to be measured for realistic flow conditions (Figure 3).





### Conclusions

This paper has outlined examples of leading practice assessment of confining strata that are important for safe and efficient mining operations that minimise environmental impacts. While not intended to be prescriptive, or comprehensive, a staged assessment approach has been recommended, with a suite of innovative tools now available for application to proposed coal seam gas or underground mining developments that are identified as high risk or are located near high value rivers or surface waters.

#### Acknowledgements

This work was funded by the Australian Research Council and National Water Commission, as part of National Centre for Groundwater Research and Training, Program 1B. Mark Whelan is thanked for designing centrifuge instrumentation systems for testing, and Dayna McGeeney is thanked for improving core test methods.

## References

AS (1990). Testing pumping of water wells. Australian Standard AS2368-1990.

- ASTM, (2010). Standard test method for measurement of hydraulic conductivity of unsaturated soils. American Society for Testing and Materials International, D 7664-10.
- Hartland, A, Timms, W., Khan, S and J McDonald (2012). Application of multiple organic tracers for assessing fluxes through aquitards and potential connectivity with surface waters. IAH Congress, Niagara, Canada, September 2012.
- Hendry M.J. and Wassenaar, L.I. (2010). Inferring Heterogeneity in Aquitards Using High-Resolution  $\delta^{2}$ H and  $\delta^{18}$ O Profiles. Groundwater 47(5): 639–645
- Laurence, D. (2011). A guide to leading practice sustainable development in mining. Australian Government, Department of Resources, Energy and Tourism.
- Neuzil C.E., (1994). How permeable are clays and shales? Water Resources Research, 30(2):145-150

- Ng, A., Ge, L, Yan,Y., Li, X, Chang, H, Zhang,k. & Rizos, C, (2010). An approach for mapping accumulated mine subsidence using small stack SAR differential interferograms in the Southern Coalfield of New South Wales, Australia', Engineering Geology, 115 (1-2)1 -15
- Timms, W, Hendry, J., Muise J, and Kerrich, R. (2009). Coupling Centrifuge Modeling and Laser Ablation ICP-MS to determine contaminant retardation in clays. *Environmental Science and Technology*. 2009, *43*, 1153–1159
- Timms, W.A. and Hendry, M.J., (2003). Application of centrifuge modelling to assess long term brine migration in thick clay till, Saskatchewan, Canada., Australian Institute of Mining and Metallurgy Conference "Water in Mining", Brisbane, October 13-15, 2003, pp. 363-372.
- Timms, W. (2012). Environmental 'time machine' the integrity of aquitards overlying coal seams. AusIMM Bulletin, April 2012 issue, pages 79-81.
- Thomas, L. (2002) Coal Geology. John Wiley & Sons, West Sussex, England.
- Wasko C.D., W.A. Timms, and B.M. Miller (2011). Groundwater Modelling in a Highly Seasonal, Fractured Rock Environment using FEFLOW.